



CONSTRUCTION & ENVIRONMENTAL MANAGEMENT PLAN

Strategic Employment Zone (Biotechnology & Life Sciences Campus)

Development

Sky Castle Ltd **\$665** 26 August 2022

CONSTRUCTION & ENVIRONMENTAL MANAGEMENT PLAN

STRATEGIC EMPLOYMENT ZONE (BIOTECHNOLOGY & LIFE SCIENCES CAMPUS) DEVELOPMENT



Multidisciplinary Consulting Engineers

NOTICE

This document has been produced by O'Connor Sutton Cronin & Associates for its client, *Sky Castle Ltd*. It may not be used for any purpose other than that specified by any other person without the written permission of the authors.



DOCUMENT CONTROL & HISTORY

| OCSC |
|------|
| Job |
| No.: |
| S665 |
| |

| Project Code | Originator | Zone Volume | Level | File Type | Role Type | Number | Status / Suitability Code | Revision |
|-----------------|------------|----------------|-------|-----------|-----------|--------|---------------------------------|----------|
| S665 | ocsc | 1A | xx | RP | С | 8000 | S4 | P04 |

| Rev. | Status | Authors | Checked | Authorised | Issue Date |
|------|--------|---------|---------|------------|------------|
| P04 | S4 | WM | AH | АН | 26.08.2022 |
| P03 | S4 | WM | AH | AH | 26.07.2022 |
| P02 | S4 | WM | AH | АН | 26.04.2022 |
| P01 | S4 | WM | AH | AH | 08.04.2022 |





TABLE OF CONTENTS

| Ι. | INTRODUCTION | |
|----|---|----|
| | APPOINTMENT | 1 |
| | SETTING | 1 |
| | ADMINISTRATIVE JURISDICTION | 2 |
| | STUDY AREA | 2 |
| | DEVELOPMENT DESCRPITION | 3 |
| 2 | CHARACTERISTICS OF THE DEVELOPMENT | 6 |
| | DEVELOPMENT & SITE OVERVIEW | 6 |
| 3 | CONSTRUCTION PROGRAMME & PHASING | 8 |
| | PHASING | 8 |
| | PROGRAMME | 10 |
| | APPLICANT & DESIGN TEAM | 10 |
| 4 | SITE ESTABLISHMENT | 11 |
| | SITE ACCESS & OPERATIONS | 11 |
| | HOARDING | 13 |
| | TREE PROTECTION | 13 |
| | ARCHAEOLOGY | 13 |
| | ENABLING WORKS & WORKS ON THE PUBLIC ROAD | |
| | INSTREAM WORKS | |
| | DEMOLITION | 17 |
| 5 | ESTIMATED CUT & FILL | 20 |
| 6 | CONSTRUCTION TRAFFIC | 22 |
| | SITE ACCESS & TRAFFIC ROUTING | |
| | L22143/R157 REROUTING | 22 |
| | CONSTRUCTION TRAFFIC VOLUMES | |
| | SITE PARKING | |
| | STAFF WELFARE | |
| | CONSTRUCTION TRAFFIC MITIGATION MEASURES | 24 |
| 7 | SITE WASTE MANAGEMENT PLAN | |
| | WASTE MANAGEMENT CATEGORIES | 27 |
| | MANAGEMENT & CONTROL SYSTEMS | |
| 8 | ENVIRONMENTAL MANAGEMENT | 31 |
| | POLLUTION PREVENTION | 31 |
| | TRAINING | 32 |
| | PROTECTION OF TREES | |
| | NOISE CONTROL | |
| | VIBRATION CONTROL | |
| | DUST CONTROL | 34 |



Project: S665

Multidisciplinary Consulting Engineers

| 9 | CONSTRUCTION PHASE MITIGATION MEASURES | 36 |
|------|--|----|
| | GENERAL MITIGATION MEASURES | 36 |
| | CEMENT-BASED MITIGATION MEASURES | |
| | SITE DRAINAGE/POLLUTION PREVENTION | 37 |
| | CONSTRUCTION TRAFFIC ACCESS & MANAGEMENT | 39 |
| 10 | HEALTH AND SAFETY | 40 |
| | GENERAL HEALTH, SAFETY AND ENVIRONMENTAL CONSIDERATION | 40 |
| | CONTROL OF SUBSTANCES HAZARDOUS TO HEALTH | 41 |
| | ENVIRONMENTAL, EMERGENCY AND ACCIDENT PROCEDURE | 41 |
| 11 | HOURS OF WORKING | 43 |
| 12 | VERIFICATION | 44 |
| | CT OF FIGURES | |
| LI | IST OF FIGURES | |
| Figu | ure 1: Development Locality Plan | 3 |
| Figu | ure 2: Proposed Development Layout | 7 |
| Figu | ure 3: Development Phasing | 9 |
| Figu | ure 4: Indicative Site Compound and Hauling Route | 12 |
| Figu | ure 5: Location of Bridges in SHD Development | 16 |
| Figu | ure 6: Road Section to be Demolished | 18 |
| Figu | ure 7: Proposed C&D Waste Storage Area (Scale: NTS) | 26 |
| LI | ST OF TABLES | |
| Tab | ble 1: Project Participants | 10 |
| | ple 2: Demolition Recycle Targets | |
| | ple 3: Development Cut & Fill Calculations | |
| | ple 4: Vibration Limits | |
| | | |



Construction & Environmental Management Plan

1 INTRODUCTION

APPOINTMENT

O'Connor Sutton Cronin & Associates (OCSC) have been appointed by Sky Castle Ltd to carry out the design of the civil engineering services associated with the development of a proposed 3-block Office Innovation Campus on lands at Moygaddy, Co. Meath, which is located northeast of the town of Maynooth, Co. Kildare.

SETTING

Maynooth environs is a large growth area, category II Town status located in south County Meath, and is an economically vibrant area with high-quality transport links to larger towns/cities. The Meath Development Plan 2021-2027 outlines the social, economic, and planning context for the Maynooth environ lands, setting the framework for the plan's policies and objectives. It has a core strategic vision that seeks to ensure that future growth is based on principles of sustainable development that meet the needs of residents per National and Regional guidelines. The environs of Maynooth is a Core Economic Area included in the Gateway Core Economic Area located on the M4 corridor. The wider Maynooth Environs Lands proposed land-use zoning includes A2 – New Residential, E1 – Strategic Employment Zones, G1 – Community Infrastructure, D1 – Tourism and H1 – High Amenity.

The delivery of the Maynooth Outer Orbital Route (MOOR) is critical to facilitating residential, high-end employment, tourist, and leisure development in the Maynooth environ lands and fulfilling the transport infrastructure needs in proximity to Maynooth University and Maynooth town.





ADMINISTRATIVE JURISDICTION

The proposed development is located primarily in the jurisdiction of Meath County Council (MCC), and therefore the Maynooth Outer Orbital Route design and the associated civil engineering services were carried out with reference to the following:

- Meath County Development Plan 2021-2027;
- Maynooth Environs Local Area Plan 2014 (incorporated into adopted MCDP);
- Regional Spatial and Economic Strategy for the Eastern and Midland Region (2019);

Even though Maynooth Environs is situated in the Meath County Council administrative area, the Maynooth Environs Local Area Plan contains an objective to liaise with Kildare County Council in the identification, design, reservation and delivery of the section of the Maynooth Outer Relief Road located within the administrative area of Meath County Council. The administrative area of Kildare County Council is located immediately adjacent to the LAP environs lands and some infrastructure improvements will be located within the Kildare County Council (KCC) administrative area. Therefore, the design will also be conducted with due regard to:

- Maynooth LAP
- Kildare County Development Plan
- Maynooth Traffic Management Plan

STUDY AREA

The subject site is located on the southernmost extent of County Meath, as shown in Figure 1, aligning with the county boundary to Co. Kildare. It is approximately 2km north of the town of Maynooth, Co. Kildare, which forms part of a larger strategic landbank on zoned lands known as Maynooth Environs. The site is immediately bound by:

- R157 Maynooth Dunboyne Road, to the east;
- Agricultural lands, to the north and south; and
- Moygaddy Stream, to the west; and



OCSC

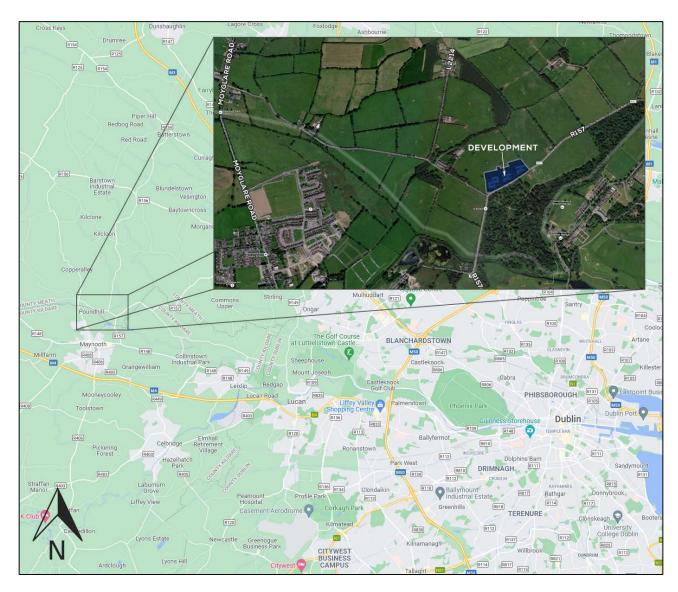


Figure 1: Development Locality Plan

DEVELOPMENT DESCRPITION

Sky Castle Limited are applying for planning permission for Phase 1 of a proposed Strategic Employment Zone Office Campus Development at Moygaddy, Co. Meath.

The proposed development comprises 3 no. office blocks and all associated site development works (GFA: 20,633.26 sq.m) as follows:





- Block A: 5 storey office building providing offices, stair and lift cores and plant rooms
 (GFA: 10,260.42 sq.m)
- Block B: 3 storey office building providing offices, stair and lift cores and plant rooms
 (GFA: 5,186.54 sq.m)
- Block C: 3 storey office building providing offices, stair and lift cores and plant rooms
 (GFA: 5,186.30 sq.m)
- The development includes a surface car park which includes 323 no. car parking spaces and 320 no. bicycle car parking spaces (including 12 no. accessible car parking spaces and 16 no. EV charging spaces)
- Undertaking of road upgrade works including the provision of a signalised junction on the R157 Dunboyne Road and the construction of a section of the Maynooth Outer Orbital Route and provision of associated pedestrian and cycle infrastructure, as well as a realignment of a section of the R157. The works to the R157 adjoin the Carton Demense Wall which is a Protected Structure (RPS Ref 91556).
- Vehicular access to the site will be provided via the R157 Dunboyne Road and provision is made for a secondary vehicular access via the proposed section of the Maynooth Outer Orbital Route.
- Provision of water, foul and surface water drainage infrastructure including pumping station.
- Provision of a new pedestrian & cycle bridge structure at the River Rye Water adjacent to the existing Kildare Bridge.
- Provision of roof mounted solar PV panels on Office Blocks A, B & C.
- Provision of 3 no. ESB Kiosks.
- Provision of bin stores, bike stands, landscaping, boundary treatments and public lighting and all other site development works and services ancillary to the proposed development.

A Natura Impact Statement (NIS) and Environmental Impact Assessment Report (EIAR) will be submitted to the planning authority with the planning application.

This document serves to inform the planning process in respect of the proposed development. It is intended that this Construction and Environmental Management Plan (CEMP) will be an interim assessment and it is not intended to be a final version to cover the eventual construction of any permitted development. A detailed Construction





Management Plan will be prepared by the appointed contractor for the works. This document will be updated continuously to take account of any necessary changes on foot of the recommendations of the EIAR, the planning process and throughout any phased construction period.

The CEMP to be prepared by the appointed contractor, and agreed upon with the Local Authority before the commencement of any construction works, will ultimately include details on the following:

- · Daily and weekly working hours;
- · Agreed haul routes for incoming materials;
- Licensed hauliers to be used;
- Disposal sites;
- Travel arrangements for construction personnel;
- Appropriate on-site parking arrangements for construction personnel to prevent overspill parking on the local road network;
- Temporary construction entrances to be provided;
- Wheel wash facilities if required;
- Road cleaning and sweeping measures to be put in place if required;
- Temporary construction signage to be put in place and maintained;
- Any proposed traffic management measures such as temporary traffic lights and signage on any public roads;
- Construction traffic routing;
- Temporary footpaths & road closures (if required);
- Fuel & oil storage;
- Noise vibration & dust monitoring and management;
- Construction waste management & disposal;
- Surface water run off management.



OCSC

2 CHARACTERISTICS OF THE DEVELOPMENT

DEVELOPMENT & SITE OVERVIEW

The overall gross site area is **c.6.94-hectares** and is zoned by Meath County Council for **Enterprise and Employment** in the Meath County Development Plan 2021 - 2027.

The site is currently greenfield and used for agricultural purposes and can be accessed from the R157, Maynooth to Dunboyne Road, which aligns with the southeastern boundary of the subject site. There is a localised high point near the centre of the site, with levels gently graded from here towards both the R157 at the southeastern boundary and the Moygaddy Stream at the northwestern boundary.

In the master plan for this area, the proposed commercial development at Moygaddy consists of 9 office blocks of flexible office space that will combine to form an innovation campus aimed at companies in the Life Science, Medical, Biotech, Agritech and Information Technology sectors and related technologies. However, for this application only 3 of these office blocks are applied for; with access provided from the R157, which aligns the south-eastern boundary of the proposed site. The proposed works also include the upgrading of a section of the R157 from the access to the medical development, up to the northeastern boundary of the site. This will include the upgrading of the junction between the R157 and the L22143. Additional to this, will be the creation of new internal access roads and car parking.

The upgrade of the proposed section of the R157 will take cognisance of the existing approved Part VIII design by Meath County Council Reference P8/10011, and the strategic plan for the Maynooth Outer Relief Road (MOOR).

A separate application will be made to the Kildare County Council for the upgrade of the R157 south of the Kildare Bridge. This overlap of applications will ensure unimpeded access to the proposed development lands for all modes of transport including vehicular and dedicated pedestrian and cyclists facilities.





The internal road layout and carpark access route will consist of a 6.0m wide carriageway that allows for access to perpendicular parking in line with section 4.4.9 of DMURS.

The proposed site layout is shown in Figure 2 below.



Figure 2: Proposed Development Layout



OCSC

3 CONSTRUCTION PROGRAMME & PHASING

PHASING

Given the limited size and scale of the proposed development it is expected that it will be developed in two individual, but sequential phases:

Phase 1: Block A & B

Phase 2: Block C

Subject to tender, individual contractors may be appointed to construct each phase as one development. Reference is made to the architect's drawing no. 2106-DSA-1A-05-DR-A-PLA-02-D5-P00 which indicates the extent of each of these phases. An excerpt of the drawing is shown in the figure overleaf:





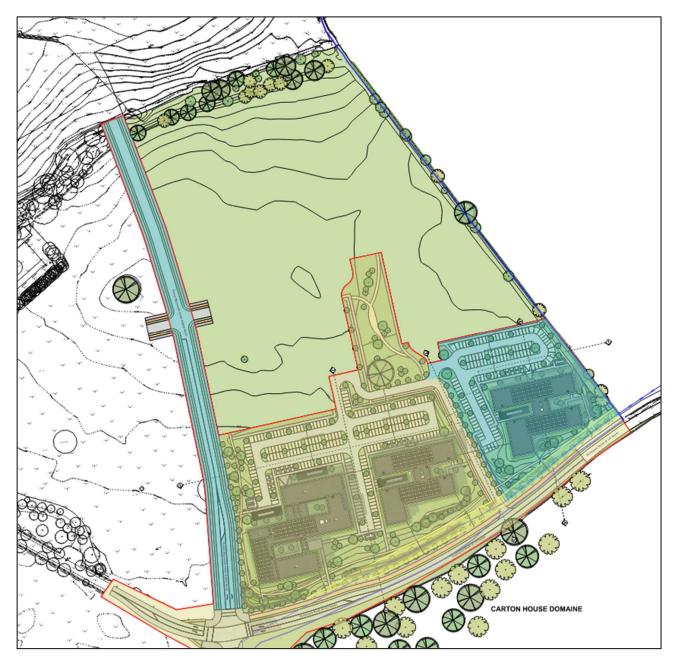


Figure 3: Development Phasing

Areas highlighted in yellow represent phase 1 of the planning application, while blue areas represent phase 2 of the planning application.





Construction & Environmental Management Plan

PROGRAMME

At present, the planned construction programme for the development is a commencement date of September 2023, with a completion date of December 2025. This means that the planned construction duration is 27 months.

The phasing will be scheduled as follows:

- Phase 1: Block A & B month 0 to month 14
- Phase 2: Block C month 12 month 27

This means that there will be a 2-month overlap between the two phases.

APPLICANT & DESIGN TEAM

The following are the main participants in the project:

| Role | Name | Contact |
|---------------------|-------------------------|--------------------|
| Applicant | Sky Castle Ltd | Ronan Barrett |
| Architect | Davey Smith Architects | Eric Govin |
| Consulting Engineer | OCSC | Anthony Horan |
| Landscape Architect | RMDA Ltd | Ronan Mac Diarmada |
| Planning Consultant | MKO | Pamela Harty |
| Main Contractor | TBC – Subject to Tender | TBC |

Table 1: Project Participants





4 SITE ESTABLISHMENT

SITE ACCESS & OPERATIONS

Site access will be provided on the R157 via the regional road network. Construction will be done through offsite and onsite construction that may require the use of mobile cranes. The crane locations (if required) will be established at a later date in consultation with the main contractor.

The location for the site compound, construction hauling route and construction site access are shown in the figure overleaf. It should be noted that these are only indicative and will be finalised prior to construction.





Figure 4: Indicative Site Compound and Hauling Route





HOARDING

Perimeter hoarding will be provided around the different phases of the site and along

the public road to prevent unauthorised access to the site. Controlled access points will

also be provided. Hoarding will be maintained to a high standard and painted or covered

as appropriate. Temporary hoarding will be provided as necessary within the site as

safety restrictions to prevent public access. The locations of this temporary hoarding

will vary as work progresses across the site.

TREE PROTECTION

Appropriate measures will be put in place to protect any trees on the site which are

designated for protection or retention under any granted planning permission for the

development. For more information and detailed measures, please refer to the EIAR

and Arborist/Tree Protection reports submitted under separate cover.

ARCHAEOLOGY

Appropriate arrangements will be made with a licensed archaeologist to monitor soil

stripping and other development works as may be conditioned in any planning

permission for the proposed development. The environmental mitigation measures are

described in detail in Chapter 15: Schedule of Mitigation and Chapter 12 Cultural

Heritage within the EIAR.

ENGINEERS IRELAND

CPd ACCREDITED EMPLOYER

Project: S665

Issued: 26 August 2022



13

ENABLING WORKS & WORKS ON THE PUBLIC ROAD

Works on the public road will be carried out subject to, and under, a Road Opening Licence from the Local Authority. All works on the public road will be carried out per the Local Authority and HSA guidelines for working on public roads, with traffic management under Chapter 8 of the TSM and the appropriate traffic management guidelines.

INSTREAM WORKS

The sustainable drainage network requires the construction of filler drains along the entire site boundary and the contribution of an outfall to the River Ryewater, which consists of the construction of a new concrete headwall at the edge of the river.

As both headwalls and the bridge are to be constructed in proximity to watercourses, OCSC has considered their construction methodology in detail.

HEADWALLS

All headwalls required for the construction of this scheme are small in nature and will be precast. As such, the site work will be minimal. The contractor will set out the position of the headwall and prepare the base with lean mix concrete or CI 808 crushed stone (product dependant). Once the base is prepared the headwall will be placed on the base in the pipeline and will be constructed from the back of the headwall.

BRIDGES

The bridge to be constructed as part of the scheme has the following key characteristics:

- Piled foundations;
- Cast in situ abutments;
- Precast deck elements;
- On deck cast in situ slabs or screeds;
- Post-fix parapets.



Project: S665



In advance of the construction of the bridge, a bridge-specific Risk Assessment and Method Statement (RAMS) shall be produced by the Contractor. This RAMS will be reviewed by the Project Supervisor Construction Stage (PSCS) to ensure that the works are taking place in a safe manner. This RAMS will also be reviewed by the designer to ensure that the construction methodology is compatible with the individual design. As this structure is over water, approval for the RAMS will also be required from the project ecologist and Inland Fisheries Ireland. The RAMS will also require a review by the relevant local authority for the structure to be built adjacent to the existing and proposed public road.

Although it is acknowledged that there are many ways to construct a structure like this, which meet the requirements of all the aforementioned bodies, the below construction sequence is envisaged at this juncture to be likely adopted for construction:

- 1. Clear the works area and install silt traps and drainage controls under archaeological and ecological supervision as required;
- 2. Prepare the area with a geotextile and piling mat of approximately 300 to 600mm of 6F material;
- 3. Install bored piles for the foundations by way of a mobile CFA piling rig;
- 4. Mobilise the in situ reinforced concrete team of steel fixers and carpenters under engineering supervision to build the abutments and central piers (where required);
- 5. Place the main deck structure in accordance with a bespoke lifting plan prepared by a competent person;
- 6. Install falsework and permanent shutters;
- 7. Fix and pour the bridge deck;
- 8. Erect parapets and complete the bridge construction.

The bridge will be constructed both over and adjacent to the live water courses as shown in the figure overleaf.







Figure 5: Location of Bridges in SHD Development

This bridge is designed to be constructible without carrying out works in the wetted area of the water courses. The structure in proximity to water and over water will be planned





and built in line with a detailed Risk Assessment and Method Statement that takes into account the requirement of Inland Fisheries Ireland and the mitigation measures as outlined in the EIAR. The structure has been preliminarily designed based on the ground conditions present local to the individual structure and are to be detail designed to the approval of Meath County Council in line with Transport Infrastructure Ireland's design criteria for such structures. The construction of the bridge will be subject to appropriate oversight and supervision as is normal for similar public works.

Any plant and machinery being used should mitigate against oil spillage by sitting on a drip tray, with bunded surround, or similar approved. Silt traps and protection nets, or similar methods to prevent silt, debris, and other material, from falling into the river during construction activity should be employed. For more information, please refer to the EIAR submitted under separate cover.

All works in or near watercourses will be carried out in line with the Guidelines on the protection of fisheries during construction works in and adjacent waters" as published by Inland Fisheries Ireland in 2016 or as updated prior to construction works.

DEMOLITION

As part of this application, a section of the existing L22143 local road will be realigned. This will entail the demolition of an existing section of the road, as indicated in the figure below.





17

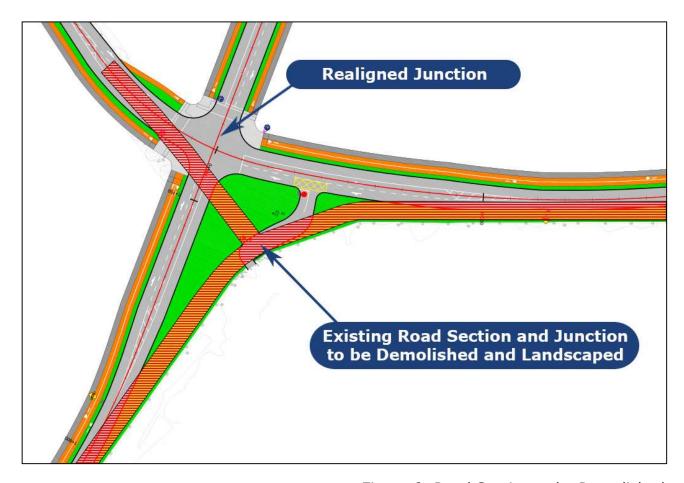


Figure 6: Road Section to be Demolished

The approximate combined demolition area of the existing road is c. 3 200 m².

Demolition of the above will generate low volumes of waste. The waste will predominantly be soil and stone with the potential for bitumen and tar to be found. Any road materials to be excavated and removed will be subject to a full suite of testing to establish if they are contaminated by way of either constituent or recent spillages. Any contaminates will be identified and disposed of in an appropriate facility should they be found.

The following table is a preliminary estimate of the demolition waste which might be generated, assuming a 200mm thick asphalt layer overlaying a 400mm thick stone layer with an average density of 2.3 tons/m³. It should be noted that these numbers are approximated and are only indicative of the final values of the site:





Multidisciplinary Consulting Engineers

Construction & Environmental Management Plan

Predicted demolition waste targets for the proposed road realignment:

| Waste Types | Waste | Recycle | | Disposal | |
|------------------------|--------|---------|--------|----------|--------|
| Traste Types | tonnes | % | tonnes | % | tonnes |
| Bound Road Materials | 1 500 | 75 | 1 125 | 25 | 375 |
| Unbound Road Materials | 3 000 | 95 | 2 850 | 5 | 150 |

Table 2: Demolition Recycle Targets

OCSO

5 ESTIMATED CUT & FILL

Topsoil and subsoil/stones will be excavated to accommodate roads, footpaths, services, and construction. It is noted that for all areas of new construction (excluding green areas such as public open spaces and gardens) that the existing topsoil needs to be removed. As is good sustainable practice the topsoil excavated on the site will all be utilised on the site and added to the existing topsoil in areas such as gardens and open spaces. This will improve the depth of the growing medium in these areas and remove any requirement to transport topsoil from the site. The geotechnical investigations of the site suggest that there is generally 100mm of topsoil in the area for construction with some areas of 200mm of topsoil uncovered in the study area. As a conservative estimate of this, OCSC has assumed that the average depth of topsoil to be excavated is 150mm. This equates to a volume of topsoil to be excavated of approximately 7,500 m³. This volume of soil can be easily accommodated in the areas of gardens and open spaces (excluding areas close to the river and stream), therefore there will not be a requirement to remove topsoil from the site. Based on a 3d ground model of the existing site the expected volume of materials has been calculated. Given that the entire site is approximately 6.94 hectares, the following calculations have been made (see Table 2 over):

- Cut & Fill is taken from Site Strip Level to Formation Level. Topsoil is excluded from the calculation.
- 150mm Topsoil Backfill Depth
- 450mm Road Build Ups
- 200mm Footpath Build Up
- 450mm Building Pad Build Ups
- An allowance has been made for some soil not being acceptable for reuse on the site.





Multidisciplinary Consulting Engineers

Construction & Environmental Management Plan

| Item | Cut Volume (m³) | | Fill Volume (m³) | | |
|------------------|-----------------|-----------------------|---|----------------------|--|
| Fill 1.6m - 2m | - | | 10 | | |
| Fill 1.2m - 1.6m | - | | 200 | | |
| Fill 0.8m - 1.2m | - | | 1 600 | | |
| Fill 0.4m - 0.8m | - | | | 6 800 | |
| Fill 0m - 0.4m | - | | | 17 700 | |
| Cut 0m - 0.4m | 11 000 | | - | | |
| Cut 0.4m - 0.8m | 2 600 | | - | | |
| Cut 0.8m - 1.2m | 450 | | - | | |
| Cut 1.2m - 1.6m | 50 | | | - | |
| Cut 1.6m - 2m | - | | - | | |
| Total Cut | Cut | Reuse | | Export | |
| Total Cut | 14 100 m³ | 10 600 m ³ | | 3 500 m ³ | |
| Total Fill | Fill Re | | use Import | | |
| -rocar + m | 26 310 m³ | 10 60 | 00 m ³ 15 710 m ³ | | |
| Total Haulage | | c. 44 200 |) Tonnes | | |

Table 3: Development Cut & Fill Calculations

The cited figures in the table above are overall cumulative cut and fill volumes and relate to all proposed works at the site. It should be noted that these numbers are approximated and will be subject to change depending on construction methodologies and ambient weather conditions at the time of the works. It was assumed that the density of excavated material is approximately 2.3 tons/m3.



Construction & Environmental Management Plan

6 CONSTRUCTION TRAFFIC

SITE ACCESS & TRAFFIC ROUTING

As mentioned previously, the site will be accessed via the R157.

Regarding traffic routing, traffic management routes will utilise the Regional & National Road network and waste will be disposed of by licensed hauliers in appropriately licensed facilities only. All final traffic management routes will be agreed upon by the contractor with the relevant Local Authority in advance of the commencement of construction.

The exact location of batching plants and disposal sites will be established once a contractor has been appointed.

L22143/R157 REROUTING

As part of the work, the L22143 & R157 are to be rerouted onto the new proposed road network. It is envisaged that this will occur without recourse to a Road closure. The Contractor will build the new road network and reroute the L22143 & R157 traffic onto the new network prior to the demolition of the existing L22143 & R157. The traffic management procedures for this will be subject to a Road Opening Licence application to Meath County Council. All Traffic Management will be carried out in accordance with Ch. 8 of the Traffic Signs Manual and be managed and controlled by appropriately skilled and experienced staff in accordance with the conditions that are set out in the Road Opening licence procedure.

CONSTRUCTION TRAFFIC VOLUMES

Project: S665

Issued: 26 August 2022

It is difficult to assess the exact quantum of traffic that will be generated during the construction period. However, to estimate the volume and rate of construction traffic,



22

OCSC OCCADA Multidisciplinary Consulting Engineers

Construction & Environmental Management Plan

it is first necessary to estimate the amount of excavation and earthworks required on the site, which is shown in the previous section.

Based on this, and from the experience of similar construction projects, it is considered that there will be a maximum of twelve HGVs serving the site during any given daytime hour. This is based upon the knowledge that it takes on average 10 minutes to load a lorry with spoil but could be as short as 5 minutes. As such, the two-way HGV traffic is unlikely to be higher than 24 vehicles per hour at any point of the day. Based on an 8-hour day and a 22 working day month, 24 vehicles per hour equates to 4,224 vehicles per month.

It is worth noting however that the 44 200 tonnes of combined recycling & disposal equate to just over 2 210 truckloads based on 20 tonnes per load. It should be further noted that two developments are earmarked for construction during a similar timeframe as this development, within the same area. It could be possible that excess cut volumes from these sites can be used for the shortfall of fill volume for this site, reducing the amount of material that needs to be imported.

Measures will be put in place to minimise the amount of construction traffic generated by the development. These measures will include the reuse of materials within the site for landscape purposes, or within adjacent sites for fill, to limit the amount of spoilage.

It will be an objective of this development to reuse as much material as possible and minimise the amount of material to be transported off-site. Furthermore, the possibility will be investigated of using excess cut material in other developments which form part of the wider masterplan, implemented within the same timeframe of this development. This will minimise the amount of material to be transported off-site, which will reduce the environmental impacts and cost to the development.

The contractor will maximise the use of precast materials or prefabricated materials wherever possible and economically viable. Adequate storage space will be provided on site for the storage of materials and a site strategy will be put in place to manage the timing of deliveries to the site. Trips by construction workers will be limited by the provision of car-sharing and Travel to Work Scheme benefits. Construction workers will





Multidisciplinary Consulting Engineers

be encouraged to use public transport to the maximum possible extent. Adequate storage space will be provided on site for the storage of materials and a site strategy will be put in place to manage the timing of deliveries to the site.

It is not anticipated that the amount of construction traffic will exceed the amount of operational traffic.

SITE PARKING

A limited number of on-site parking will be provided for construction workers and site visitors.

STAFF WELFARE

Appropriate welfare facilities will be provided on site for construction staff and will include, inter alia:

- · Canteen facilities;
- Toilet Facilities;
- Office accommodation;
- Drying areas/changing areas;
- Tool storage areas.

CONSTRUCTION TRAFFIC MITIGATION MEASURES

The appointed contractor will put in place measures to keep public roads free of detritus and debris. This will include undertaking regular road sweeping by a mechanical sweeper and the provision of wheel wash facilities on the site.



OCSC.

24

Project: S665

7 SITE WASTE MANAGEMENT PLAN

Waste materials generated will be segregated on site. This will allow for the maximum possible degree of recycling. Where on-site segregation of certain waste types is not practical, off-site segregation will be carried out. Skips and receptacles will be provided to facilitate segregation at the source.

All waste receptacles leaving the site will be covered or enclosed. The on-site waste storage area will be secured within the overall site which will be hoarded off from the public and unauthorised access.

The appointed waste contractor will collect and transfer the waste as receptacles are filled. Any soil removed off-site will be carried by contractors licensed under the Waste Management Acts 1996 - 2008, the Waste Management (Collection Permit) Regulations 2007 and Amendments and the Waste Management (Facility Permit & Registration) Regulations 2007 and Amendments.

All waste arisings will be handled by an approved waste contractor holding a current waste collection permit. All waste arisings requiring disposal off-site will be disposed of at a facility holding the appropriate licence or permit, as required. Written records will be maintained by the contractor(s) detailing the waste arising throughout the construction phase, the classification of each waste type, the contact details and the waste collection permit number of all waste contractors who collect waste from the site and the end destination and waste facility permit or licence number for all waste removed and disposed of off-site.

Dedicated bunded storage containers will be provided for hazardous wastes such as batteries, paints, oils, chemicals etc. if required.

The management of the main waste streams is detailed in the figure overleaf:





Construction & Environmental Management Plan

Multidisciplinary Consulting Engineers

Cardboard

Cardboard

Timber

Blacktop

Blacktop

See Blocks





Figure 7: Proposed C&D Waste Storage Area (Scale: NTS)



Project: S665



Construction & Environmental Management Plan

WASTE MANAGEMENT CATEGORIES

SOIL/SUBSOIL

Any soil removed off-site will be carried by contractors licensed under the Waste

Management Acts 1996 - 2011, the Waste Management (Collection Permit) Regulations

2007 and Amendments and the Waste Management (Facility Permit & Registration)

Regulations 2007 and Amendments.

If any of the excavated spoil is found to be clean/inert, the site manager will investigate

whether nearby construction sites may require clean fill material, to both minimise the

costs of transport and to reuse as much material as possible. Any soil/subsoil deemed

to be contaminated will be stored separately from the clean and inert soil/subsoil. The

material will be appropriately classified as non-hazardous or hazardous under the

www.hazwasteonline.com application and EC Council Decision 2003/33/EC, which

establishes the criteria for the acceptance of waste at landfills, before being transported

to an appropriately permitted/licensed facility by permitted contractors.

CONCRETE, BRICKS, TILES & CERAMICS

The majority of concrete, bricks, tiles and ceramics generated as part of the construction

works are expected to be clean, inert material and should be recycled, where possible.

HARD PLASTIC

Since hard plastic is a highly recyclable material, much of the plastic generated will be

primarily from material off-cuts. It will be diverted from landfill and recycled. All

recyclable plastic will be segregated and recycled, where possible.

TIMBER

Timber that is uncontaminated, i.e. free from paints, preservatives, glues etc., will be

27

segregated and stored in skips.



Project: S665



Strategic Employment Zone (Biotechnology & Life Sciences Campus) Development

Construction & Environmental Management Plan

METAL

Metals will be segregated into mixed ferrous, cladding, aluminium, high-grade stainless

steel, low-grade stainless steel etc. categories, where practical. Metal is highly

recyclable and numerous companies will accept these materials. Metals will be

segregated and stored in skips.

PLASTERBOARD

There are currently several recycling services for plasterboard in Ireland. Plasterboard

from the construction phase will be stored in a separate skip, pending collection for

recycling. The site manager will ensure that the oversupply of new plasterboard is

carefully monitored to minimise waste.

GLASS

Glass materials will be segregated for recycling, where possible.

ORGANIC (FOOD) WASTE

An on-site canteen will be provided to allow workers to prepare and eat food. This facility

will incorporate provisions so that organic waste will be segregated for separate

collection. Segregation at source and separate collection of organic waste is required

under the Waste Management (Food Waste) Regulations 2009 (if food is prepared on-

site).

WASTE ELECTRICAL AND ELECTRONIC EQUIPMENT (WEEE)

WEEE that does not contain hazardous components will be stored in dedicated covered

cages/receptacles/pallets pending collection for recycling. There are not expected to be

any significant amounts of such materials as there are no existing buildings on the

28

subject site.

Engineers pd ACCREDITED EMPLOYER

Project: S665



Strategic Employment Zone (Biotechnology & Life Sciences ${\sf Campus)} \ {\sf Development}$

Construction & Environmental Management Plan

O'Connor Sutton Cronin & Associate

Multidisciplinary Consulting Engineers

NON-RECYCLABLE WASTE

C&D waste which is not suitable for reuse or recovery will be placed in separate skips

or other receptacles. This will include polystyrene, some cardboard and plastic which

are deemed unsuitable for recycling.

Before removal from the site, the non-recyclable waste skip/receptacle will be examined

by a member of the waste team to determine if recyclable materials have been

misplaced. If this is the case, efforts will be made to determine the cause of the waste

not being segregated correctly and recyclable waste will be removed and placed into

the appropriate receptacle.

HAZARDOUS WASTES

On-site storage of any hazardous wastes produced (i.e. contaminated soil and/or waste

fuels) will be kept to a minimum, with removal off-site organised regularly. Storage of

all hazardous wastes on site will be undertaken to minimise exposure to on-site

personnel and the public and to also minimise the potential for environmental impacts.

MANAGEMENT & CONTROL SYSTEMS

It will be the role of an appointed Waste Manager to try to find alternative options for

waste before sending it to the landfill. Waste materials will be stored in the specifically

designated compound. All waste collected from the site will be by a permitted waste

contractor, under the Waste Management (Collection Permit) Regulations 2007 as

amended. The contractor will provide the Waste Manager on site with documentation of

the waste to be removed and a copy of the waste collection permit. Before the waste

leaves the site, the Waste Manager will have documentation to show where the waste

is being taken to, and that the facility is licensed to accept the particular waste. A

receipt will be issued for each load that leaves the site.

ENGINEERS IRELAND

CPd ACCREDITED EMPLOYER

Project: S665

Issued: 26 August 2022



29

All waste will be documented before leaving the site. Waste will be weighed by the contractor, either by a weighting mechanism on the truck or at the receiving facility. These waste records will be maintained on-site by the Contractor. All movement of waste and the use of waste contractors will be undertaken under the Waste Management Acts 1996 - 2008, Waste Management (Collection Permit) Regulations 2007 and Amendments and Waste Management (Facility Permit & Registration) Regulations 2007 and Amendments. This includes the requirement for all waste contractors to have a waste collection permit issued by the NWCPO. The nominated project Waste Manager will maintain a copy of all waste collection permits.

Some wastes may be transported to another site for reuse on that site. The Waste Manager will be in contact with other sites to ensure that as much waste is reused as possible, such as concrete for fill purposes etc. All wastes leaving the site will be placed in appropriate containers. Any concrete, soil, gravel, or broken stone transported offsite will be covered to prevent dust or particle emissions from the load.

If the waste is being transported to another site, a copy of the Local Authority waste permit or EPA Waste Licence for that site will be provided to the nominated project Waste Manager. If the waste is being shipped abroad, a copy of the Transfrontier Shipping (TFS) document will be obtained from Dublin City Council (as the relevant authority on behalf of all local authorities in Ireland) and kept on-site along with details of the final destination (permits, licences etc.). A receipt from the final destination of the material will be kept as part of the on-site waste management records.

All information will be entered into a waste management recording system to be maintained on-site.





8 ENVIRONMENTAL MANAGEMENT

A full suite of Environmental Mitigation Measures are described in detail in Chapter 15: Schedule of Mitigation of the EIAR. 'The CEMP will be updated in accordance with the planning permission and any mitigation contained within the permission.

POLLUTION PREVENTION

Pollution prevention measures will be undertaken per best practice guidelines from Inland Fisheries Ireland (2016). There are no sensitive fisheries habitats on the site, however drainage ditches lead to the River Rye. A programme for the control of sediment will therefore be required. This will be put in place by the appointed contractor.

Only sediment-free run-off is to leave the site. A suitably sized detention basin or settlement area will be installed at the lowest point before discharge where excess run-off must leave the site. Silt curtains or earth berms will be used to channel run-off to locations where it can be controlled. These may take the form of an open detention area or, where the need arises, a portable skip/s, or similar, where inflow passes through straw bales, gravel etc.

The Site Manager will be responsible for the pollution prevention programme and will ensure that at least daily checks are carried out to ensure compliance. A record of these checks will be maintained.

The site compound will include a dedicated bund for the storage of dangerous substances including fuels, oils etc. Refuelling of vehicles/machinery will only be carried out within the bunded area. The site compound will display emergency contact details for Inland Fisheries Ireland, the National Parks and Wildlife Service, the Local Council, and the Environmental Protection Agency in the event of a pollution incident or environmental emergency. Adequate spill kits will be available in the event of a spill of oil or other hazardous substance.



, ,

TRAINING

All site personnel will be trained in the importance of good environmental practices

including reporting to the Site Manager when pollution, or the potential for pollution, is

suspected.

PROTECTION OF TREES

As noted previously, appropriate measures will be put in place to protect any trees on

the site which are designated for protection or retention under any granted planning

permission for the development. For more information and detailed measures, please

refer to the EIAR and Arborist/Tree Protection reports submitted under separate cover.

NOISE CONTROL

Measures will be implemented to minimise the impact of noise emissions at sensitive

locations during the construction phase. Such measures will include the following:

• Construction contractors will be required to comply with the requirements of the

European Communities (Construction Plant and Equipment) (Permissible Noise

Levels) Regulations and the Safety, Health and Welfare at Work (Control of Noise at

Work) Regulations;

All plant items used during the construction phase should comply with standards

outlined in the 'Safety, Health and Welfare at Work (Control of Noise at Work)

Regulations' and the 'European Communities (Construction Plant and Equipment)

(Permissible Noise Levels) Regulations'. Reference will be made to BS 5228: Part 1:

2009 (Noise Control on Construction and Open Sites - Part 1. Code of Practice for

Basic Information and Procedures for Noise Control) and will include the following

mitigation measures:

Training of site staff in the proper use and maintenance of tools and equipment;

ENGINEERS IRELAND

CPd ACCREDITED EMPLOYER

Project: S665

Issued: 26 August 2022



32

- The positioning of machinery on-site to reduce the emission of noise and to site personnel;
- Sources of significant noise will be enclosed where practicable;
- Machines that could be in intermittent use will be shut down between work periods or will be throttled down to a minimum;
- A plant known to emit noise strongly in one direction will, when possible, be orientated so that the noise is directed away from noise-sensitive areas; and
- Plant and/or methods of work causing significant levels of vibration at sensitive premises will be replaced by other less intrusive plants and/or methods of working where practicable.
- The inherently quiet plant will be selected where appropriate;
- Screening and enclosures will be utilised in areas where construction works are continuing in one area for a long period or around items such as generators or high-duty compressors. For maximum effectiveness, a screen will be positioned as close as possible to either the noise source or the receiver. The screen will be constructed of material with a mass of >7kg/m² and should have no gaps or joints in the barrier material. This can be used to limit noise impact to any noise-sensitive receptors;
- Operators of all mobile equipment will be instructed to avoid unnecessary revving of machinery and mobile equipment will be throttled down or switched off when not in use;
- Accordingly, where possible all construction traffic to be used on-site will have effective well- maintained silencers; and
- All mobile plants will be maintained to a high standard to reduce any tonal or impulsive sounds.

For more information on noise control, including indicative locations for noise monitoring, please refer to the EIAR submitted under separate cover.

VIBRATION CONTROL





Any construction works that have the potential to cause vibration at sensitive receptors will be carried out per the limit values in Table 3 hereunder, at the most affected sensitive receptor.

| Allowable PPV (mm/s) at Sensitive Receptors at Given Frequencies (Hz) | | |
|---|------------|-----------------|
| <10 Hz | 10 – 15 Hz | 50 Hz and above |
| 8 mm/s | 12.5 mm/s | 20 mm/s |

Table 4: Vibration Limits

DUST CONTROL

The main activities that may give rise to dust emissions during construction include the following:

- Materials handling and storage; and
- Movement of vehicles (particularly HGVs) and mobile plants.

The following mitigation measures will be implemented on-site during the construction phase, as required:

- · Site roads shall be regularly cleaned and maintained as appropriate;
- Hard surface roads shall be swept to remove mud and aggregate materials from their surface as a result of the development works;
- Any un-surfaced roads shall be restricted to essential site traffic only;
- Any road that has the potential to give rise to fugitive dust may be regularly watered,
 as appropriate, during extended dry and/or windy conditions;
- On-site speed limits will be stipulated to prevent the unnecessary generation of fugitive dust emissions;
- Material handling systems and site stockpiling of materials shall be designed and laid out to minimise exposure to the wind;
- A complaints register will be maintained on-site and any complaints relating to dust emissions will be immediately dealt with;



- Multidisciplinary Consulting Engineers
- In periods of dry weather when dust emissions would be greatest, a road sweeper, which would also dampen the road, will be employed to prevent the generation of dust;
- Water misting or sprays shall be used as required if particularly dusty activities are necessary during dry or windy periods; and
- If appropriate, dust monitoring will be carried out during the construction phase of the scheme. If the level of dust is found to exceed 350mg/m²day in the vicinity of the site, further mitigation measures will be incorporated into the construction of the proposed scheme.

For more information on dust control, including indicative locations for dust monitoring, please refer to the EIAR submitted under separate cover.





9 CONSTRUCTION MEASURES

PHASE

MITIGATION

GENERAL MITIGATION MEASURES

The following general environmental mitigation measures are proposed during the construction phase:

- Before the outset of these works, small defined works areas will be fenced off at the
 location of the storm water outfalls (between the main construction site and both
 water courses). Silt fences will be attached to these fences. The silt fence will provide
 a solid barrier between the proposed pipelaying works and the Rye Water River and
 the Blackhall Little River
- The necessary pipelaying works will be undertaken within this defined area.
- Following the installation of the pipework and reinstatement of the ground, the small section of the silt fence that protects the Rye Water River or the Blackhall Little River will be removed to facilitate the construction of the outfall.
- No instream works will take place outside the period July 31st September 31st in line with Inland Fisheries Ireland (2016) Guidelines on Protection of Fisheries During Construction Works in and Adjacent to Waters.
- Cofferdams will be constructed using one-tonne sandbags at the edge of the Rye Water River and the Blackhall Little River at the outfall point to create dry working areas.
- A submersible pump will be used to dewater inside the cofferdam area and will
 discharge any waters to land at a location of over 30m from the rivers. The pumped
 waters will discharge through a silt bag.
- The bankside will be excavated and a small pre-cast concrete headwall installed (with outfall pipe included).
- The banks and channel beds will be reinstated to avoid erosion or runoff of silt.
 Following this, the dams will be removed.

36

The surface water discharge point is likely to take less than one day to install.



Project: S665

Issued: 26 August 2022



 Sondes will be put in place in the Rye Water River and the Blackhall Little River upstream and downstream of the works area. These will continuously measure turbidity throughout the construction period. If there is a 10% or greater difference between upstream and downstream turbidity, an alarm will sound and a message will be sent to the site foreman and the ECoW. Works will be ceased.

CEMENT-BASED MITIGATION MEASURES

To avoid the release of cement-based material during construction, the following measures are proposed:

- No batching of wet-cement products will occur on site. Ready-mixed supply of wet concrete products and pre-cast elements for culverts and concrete works will be used.
- No washing out of any plant used in concrete transport or concreting operations will be allowed on-site;
- Where concrete is delivered on-site, only chute cleaning will be permitted, using the smallest volume of water possible. No discharge of cement-contaminated waters to the construction phase drainage system or directly to any artificial drain or watercourse will be allowed.
- Use weather forecasting to plan dry days for pouring concrete;
- Ensure pour site is free of standing water and plastic covers will be ready in case of sudden rainfall event.

SITE DRAINAGE/POLLUTION PREVENTION

Prior to the commencement of any construction activities, mitigation measures will be put in place to ensure the protection of surface water during the works. Surface waters will be managed, allowing water to percolate naturally to ground. Particular emphasis will also be placed on preventing any hazardous materials entering the surface water management system as well as spills or leaks of fuel oils.



The following measures will be put in place to prevent the transportation of silt laden water or pollutants from entering the wider environments including downstream watercourses.

- A solid boundary fence will be constructed around the construction footprint in order to create a defined perimeter for the proposed works, leaving a natural vegetation buffer between the construction footprint and the stream.
- No works will be undertaken outside the confines of this fence with the exception of the installation of the two surface water outfalls, which will be undertaken as a separate element of the development that is described below.
- A silt fence will also be attached to this boundary fence. This will protect the stream
 from any potential sediment laden surface water run-off generated during
 construction activities. The silt fence will comprise a geotextile membrane that will
 buried beneath the ground to filter any run-off that may occur as a result of the
 proposed works.
- The silt fence will be monitored throughout the proposed works and will remain in place after the works are completed and until the exposed earth has re-vegetated.
- As construction advances there may be a small requirement to collect and treat surface water within the site. This will be completed using perimeter swales at low points around the construction areas, and if required water will be pumped from the swales into sediment bags prior to overland discharge allowing water to percolate naturally to ground;
- Discharge onto ground will be via a silt bag which will filter any remaining sediment from the pumped water.
- The entire discharge area from silt bags will be enclosed by a perimeter of double silt fencing;
- Any proposed discharge area will avoid potential surface water ponding areas, and will only be located where suitable subsoils are present;
- Daily monitoring and inspections of site drainage during construction will be completed;
- Earthworks will take place during periods of low rainfall to reduce run-off and potential siltation of watercourses; and,



Good construction practices such wheel washers and dust suppression on-site roads,

and regular plant maintenance will ensure minimal risk.

CONSTRUCTION TRAFFIC ACCESS & MANAGEMENT

The following is a list of the proposed traffic management measures to be adopted

during the construction works:

Warning signs / Advanced warning signs will be installed at appropriate locations in

advance of the construction access locations;

Construction and delivery vehicles will be instructed to use only the approved and

agreed means of access, and movement of construction vehicles will be restricted to

these designated routes;

Appropriate vehicles will be used to minimise environmental impacts from

transporting construction material, for example, the use of dust covers on HGVs

carrying dust-producing material;

Speed limits of construction vehicles are to be managed by appropriate signage, to

promote low vehicular speeds; No vehicle will be allowed to stop or park on the

access road to the proposed development site.

• Ample parking will be provided within the site to cater for the staff and visitors during

the construction phases of the proposed development.

On-site wheel washing will be undertaken for construction vehicles to remove any

debris prior to leaving the site, and to remove any potential debris on the local roads

if it is deemed necessary; All vehicles will be suitably serviced and maintained to

avoid any leaks or spillage of oil, petrol or diesel. All scheduled maintenance will not

be carried out on the public highway; and

Minimal impact on the surrounding road network will be ensured.

ENGINEERS IRELAND

CPC ACCREDITED EMPLOYER

Project: S665

Issued: 26 August 2022



Multidisciplinary Consulting Engineers

10 HEALTH AND SAFETY

GENERAL HEALTH, SAFETY AND ENVIRONMENTAL CONSIDERATION

Construction works will be carried out in such a way as to limit, as far as practicable, adverse environmental impact. Works will be carried out under the following general provisions:

Planning approvals from the Local Authority;

Requirements of the Local Authority.

As part of any Construction Method Statement, the process will ensure that construction techniques and materials used are a fundamental consideration of the design and intended long-term use and that the aims below are achieved:

Design for durability and low maintenance;

Design for flexibility and adaptability;

Use of materials from sustainable sources;

Use of local materials where possible.

Safety, health, and environmental issues of the development are primary considerations in the construction methods adopted. The construction team will develop detailed health and safety plans, and specific environmental, fire and accident procedures to suit the construction sequence of the development.

Contractors involved in the development will ensure that all non-English speaking employees are provided with relevant Health and Safety information in their national language. All contractors will be required to adopt the relevant skills certification required for that element of the work. A site-specific Safety Statement and a detailed Construction Stage Safety & Health Plan will be compiled before any works on-site and will be per the Health & Safety Authority and Local Authority guidelines.



40

Issued: 26 August 2022

Project: S665



CONTROL OF SUBSTANCES HAZARDOUS TO HEALTH

The strategy for controlling all substances and all work processes that may generate hazardous substances will have to be addressed and control measures put in place. Some of the control measures to be employed include the following:

- All fuel and chemicals are to be stored in designated areas, with deliveries of hazardous materials, supervised.
- Storage tanks and container facilities will be appropriately bundled.
- In the case of spills or discharges, remedial action will be taken as soon as possible under company procedures.
- Personal protective equipment (PPE) suitable to the pertaining conditions will be used by all site personnel.

ENVIRONMENTAL, EMERGENCY AND ACCIDENT PROCEDURE

Measures will be carried out to avoid environmental incidents, however, if these occur then the following types must be reported to the responsible person in the construction team. The overall strategy in the event of a spillage will be to 'Stop-Contain-Notify' in the event of:

- Spills or discharges to the atmosphere, water supplies, sewage systems, rivers, and other watercourses, or the ground:
 - Any chemical products
 - Oils or fuels
 - Effluent/fumes and gases
 - Waste or contaminated materials
- Damage to existing:
 - Trees and wildlife
 - Flora and existing local habitats
- Any environmental incidents that could lead to:
 - Local Authority or regulatory enforcement



41

Issued: 26 August 2022

Project: S665



Public complaint

Emergency routes and procedures will be continuously adapted to suit the construction sequence and stage of the Development. An Emergency & Evacuation Plan will be prepared following the guidelines detailed below and updated regularly during construction:

- Definition of the management organisation and responsibility for safety
- Definition of appropriate fire prevention measures, including good housekeeping of site, welfare facilities and offices.
- Adequate provision of fire extinguishers across the site.
- Use of non-flammable/fire retardant materials for protection of finished works.
- · Safe use and safe storage of flammable materials of all categories, whether solid, liquid or gas.
- Appropriate waste management procedures.
- Monitoring the type and frequency of fire inspections/audits.
- Development of evacuation plans, including escape routes, muster stations, means of sounding alarms and general emergency procedures.
- Site safety inductions and fire drills.
- The application of permit systems for Hot works, Confined Space Entry and Electrical Access Control.
- · The provision of first aiders. Checking of emergency routes is available and unobstructed at all times.
- Liaison with the emergency services and occupants of the adjacent buildings.

First aid facilities will be established and at least one trained first aider will be present on-site at all times. In addition, trained Fire Wardens / Fire Marshalls will be in place on-site to address fire safety.





11 HOURS OF WORKING

Construction operations will be carried out under any granted planning conditions. It is expected that normal working hours will be from 07:00 - 19:00 Monday to Friday and from 08:00 - 15:00 on Saturdays.

It may be necessary for some specific construction activities to take place outside of these times and in those cases, a specific derogation will be sought from the Local Planning Authority.

Deliveries to the site will be arranged to arrive within normal working hours as set out above.

There may, again, be specific deliveries which need to arrive outside of these hours e.g. in respect of wide loads. In all such cases, the applicant will again liaise and agree to any necessary derogations with the Local Planning Authority.





43

12 VERIFICATION

This report was compiled and verified by:

Wian Marais BE (US), BE (Hons) (UP), Professional Engineer (ECSA)

Civil Engineer

O'Connor Sutton Cronin & Associates







